Public Informational Meeting

Rochester Police Department Reorganization RPD Goodman Section and SE Neighborhood Service Center

Presentation at 6:00 p.m.

Date:October 3, 2018Time:5:45 p.m. – 7:45 p.m.Location:Thomas P. Ryan R-Center530 Webster AvenueRochester, New York

City of Rochester Department of Environmental Services Bureau of Architecture and Engineering, Architectural Services 414 Andrews Street, Rochester, NY





City of Rochester, NY Lovely A. Warren, Mayor Rochester City Council City of Rochester Police Chief Mark L. Simmons



RPD REORGANIZATION PLAN: 5-SECTION MODEL

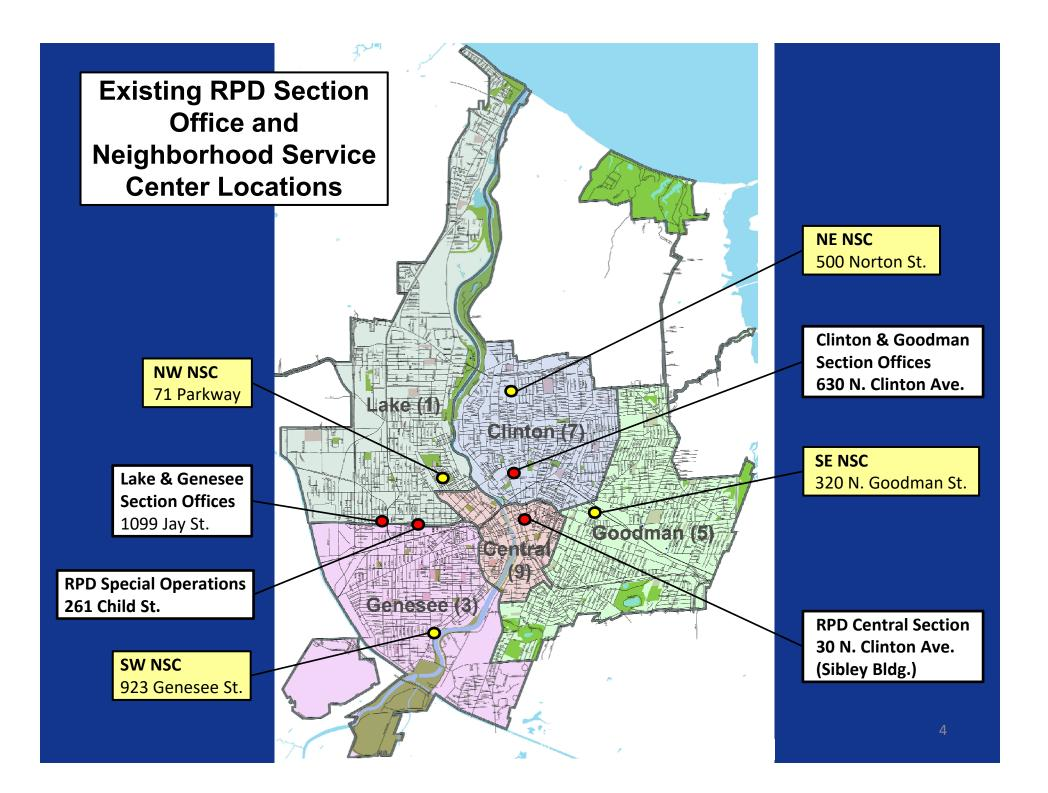
In April 2015, Mayor Lovely A. Warren and former Rochester Police Chief Michael Ciminelli officially implemented the Rochester Police Department Reorganization Plan, returning officers to a neighborhood beat structure so they can engage in true community policing activities.

In March 2017, the Patrol Division Reorganization evaluation was formally released:

- New five-section patrol model is working successfully and analysis used to determine section and car-beat boundaries was accurate.
- Overtime hours driven by personnel shortages and response times declined, as did citizen requests to speak to a responding officer's supervisor.
- Work load among most of the car beats is evenly distributed and majority of service calls are answered by the patrol officer assigned to the beat of the caller address.
- Rates of Part 1 crime, those determined by the FBI to be the most serious, declined.

The 2017 evaluation provided confidence that the Section boundaries and car beats were established correctly and the RPD could now start making the capital investments to identify sites and locate offices in each section.

To read the full reports, visit www.cityofrochester.gov/RPDOpenData/



Reorganization Plan for Patrol Divisions:

Section

Goodman Section (SE) Lake Section (NW) Genesee Section (SW) Clinton Section (NE) Central Section (Downtown/Center)

<u>Address</u>

630 N. Clinton Avenue
1099 Jay Street
1099 Jay Street
630 N. Clinton Avenue
30 N. Clinton Avenue

Reorganization Plan Relocate Relocate Relocate Remain in place Remain in place

Reorganization Plan for Neighborhood Service Centers:

Location	<u>Address</u>
SE NSC	320 N. Goodman
NW NSC	71 Parkway
SW NSC	923 Genesee St.
NE NSC	500 Norton St.

Reorganization Plan

Co-locate with new Goodman Section office Co-locate with new Lake Section office Co-locate with new Genesee Section office Remain in place

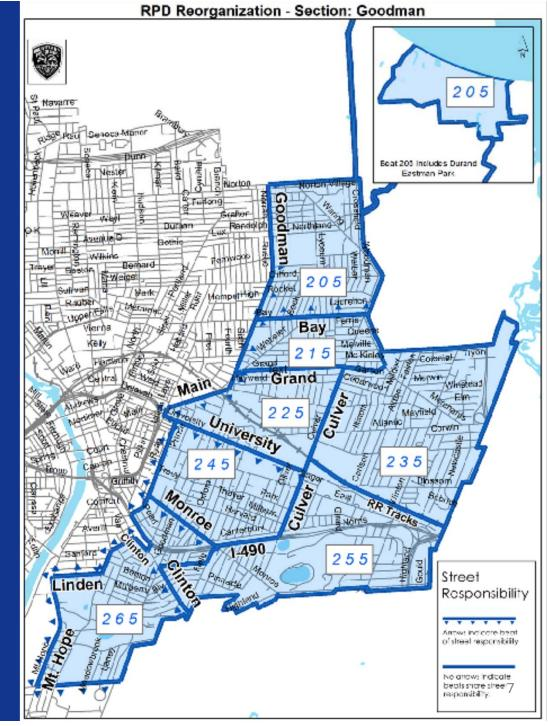
RPD GOODMAN SECTION OFFICE & SOUTHEAST NEIGHBORHOOD SERVICE CENTER

ROCHESTER POLICE DEPARTMENT – GOODMAN SECTION



Captain Lloyd Cuyler

 The Goodman Section is comprised of seven (7) patrol beats, as shown on map at the right, numbered 205, 215, 225, 235, 245, 255, and 265



SOUTHEAST QUADRANT SERVICE CENTER

Assistant NSC Administrator

- Nancy Johns-Price **NSC Administrator**
- Kelvin Knight
- Lt. Frank Alberti **NSC RPD Lieutenant**

Neighborhoods:

- ABC Streets
- Atlantic, Culver, East Main (ACE)
- Azalea
- Beechwood
- Bensonhurst
- Browncroft
- Cobb's Hill
- Culver Merchants
- Culver University East

- East Main, Mustard, PACE **Atlantic Avenue** (EMMA)
- Highland Park
- Lilac
- Lock 66
- Neighborhood of the Arts
- North East Main **Neighbors United** (NEMNU)
 - North Edge
- North Winton Village

- Park Central
- Park Meigs
- Pearl Meigs Monroe
- Pocket
- South Wedge
- Swillburg
- Triangle
- Upper Monroe
- Wadsworth Square



Nancy Johns-Price **Administrator**

NEIGHBORHOOD SERVICE CENTER SOUTHEAST QUADRANT

Your Neighborhood Quadrant Service Centers provide many quality of life services, such as the following:

- Addressing Quality of Life Issues
 - Code violations complaints
 - Landlord issues
 - Illegal Dumping/Refuse/Trash
- Neighborhood/Public Safety Concerns
 - Housing Issues
 - Drug house identification
 - Disorderly people, illegal activities and public disturbances
 - Crime Prevention Information
 - PAC-TAC and Neighborhood Watch Programs
 - Nuisance activities which occur chronically at a location
 - Home and Business Safety Tips
- Business Permits
- Handicap Permits

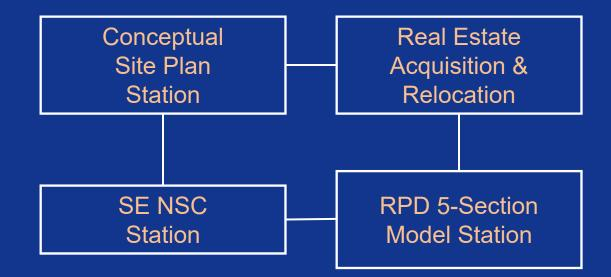
DES ARCHITECTURAL SERVICES ARCHITECTURAL PROGRAMMING AND SITE SEARCH

Assistant City Engineer Holly Barrett, P.E.

City DES Architectural Services has been charged with engaging an architectural firm to establish program requirements and identify potential sites for each new section office.

AGENDA

- Site Selection Overview
- Schematic Concept for the Goodman Section
- Breakout Stations for questions and comments:



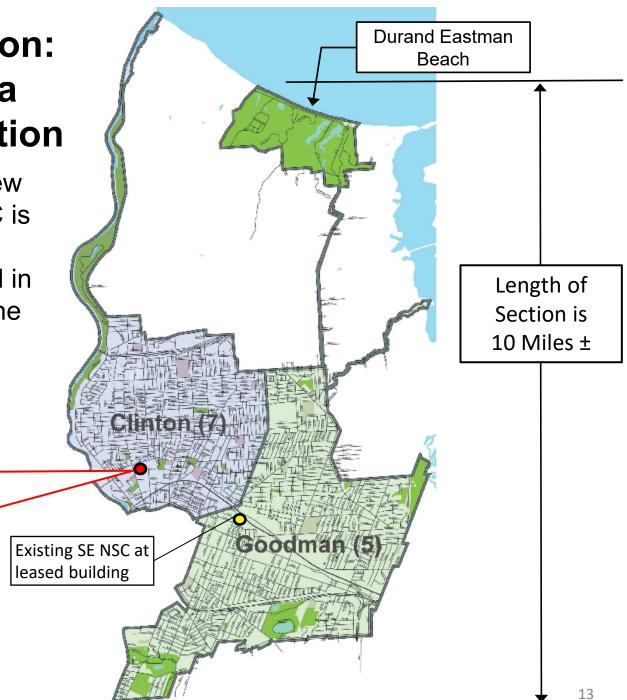
PROJECT TEAM

- Mayor Lovely A. Warren
- Police Chief Mark L. Simmons
- Deputy Chief Scott Peters
- DES Commissioner Norman H. Jones
- NBD Commissioner Baye' M. Muhammad
- Director of Real Estate Paul Scuderi
- City Engineer Kamal Crues, P.E.
- Assistant City Engineer Holly Barrett, P.E.
- City DES Architect Lillian Forte, R.A.
- Architectura P.C. (City WBE)
- Highland Planning L.L.C. (City WBE)

Goodman Section: The need for a centralized location

Optimal location for new Section office and NSC is within the Goodman Section and centralized in order to better serve the entire community.

> Existing office is in wrong Section!!



The programming established the minimum requirements for operational needs, staffing and parking criteria. We then looked at locations throughout the City grid to fit the requirements, much like a piece in a puzzle!



Minimum Facility Design Criteria

Total 2.0 – 3.0 Acres of site required for:

- New two-story 18,000 S.F. building for RPD and NSC (approx. 98 staff)
 - Administrative Offices for 6 NSC staff & 92 RPD staff
 - Public Service Lobby & Counters
 - Community Room
 - Patrol & Investigation Work Areas
 - Locker Rooms & Support Spaces

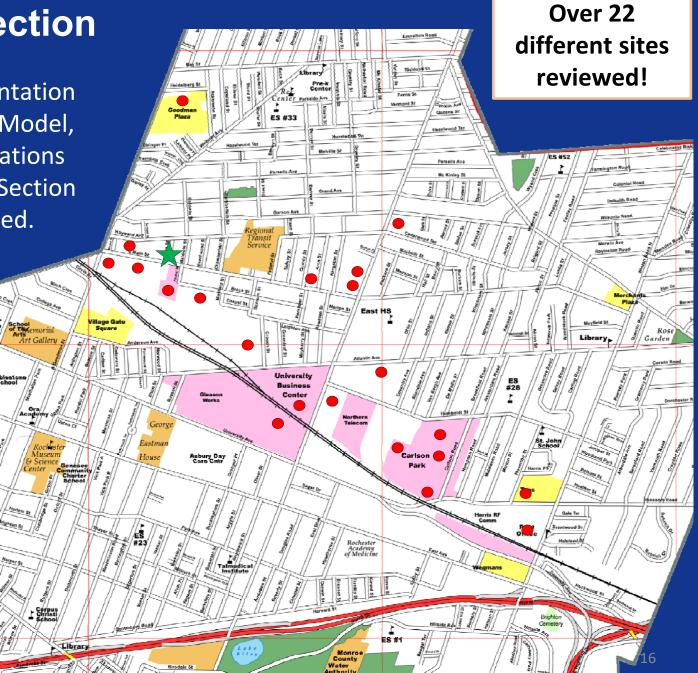
• Parking and green space:

- Public sidewalks, green space, bike racks, public benches & tables
- Approx. 150 Parking Spaces, 32 Public, 42 Patrol Vehicles, 70 – Personal Vehicles (including shift changes), 6 – Office Staff
- > Multiple entrances & exits for RPD, public parking & pedestrian areas
- Snow Storage

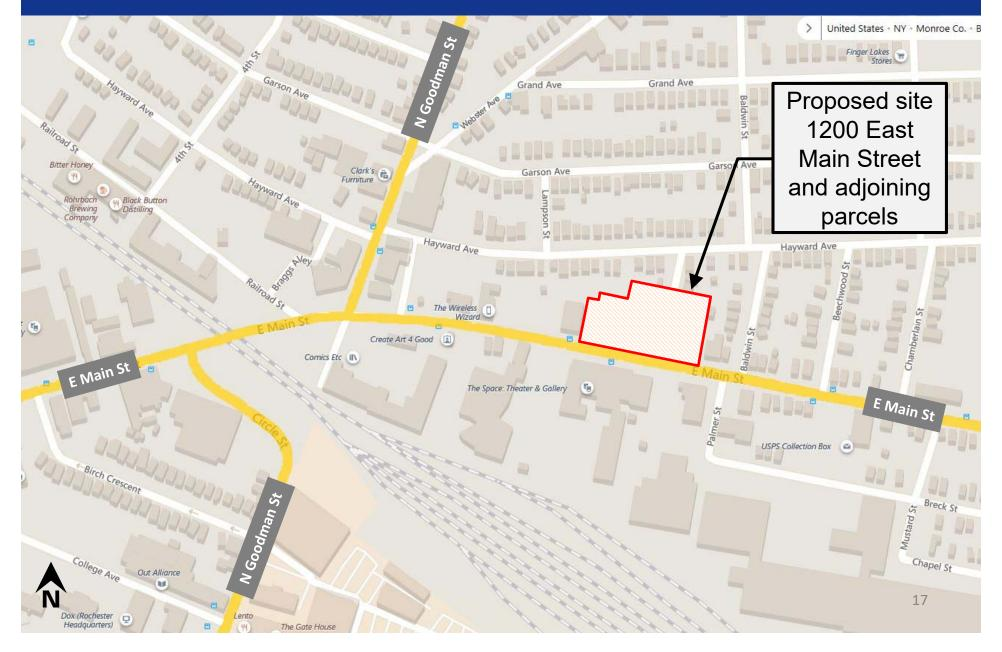
Goodman Section

To facilitate implementation of the RPD 5-Section Model, over 22 different locations within the Goodman Section have been reviewed.

The goal has been to find a centrally located site that meets the acreage, customer, and operational needs.

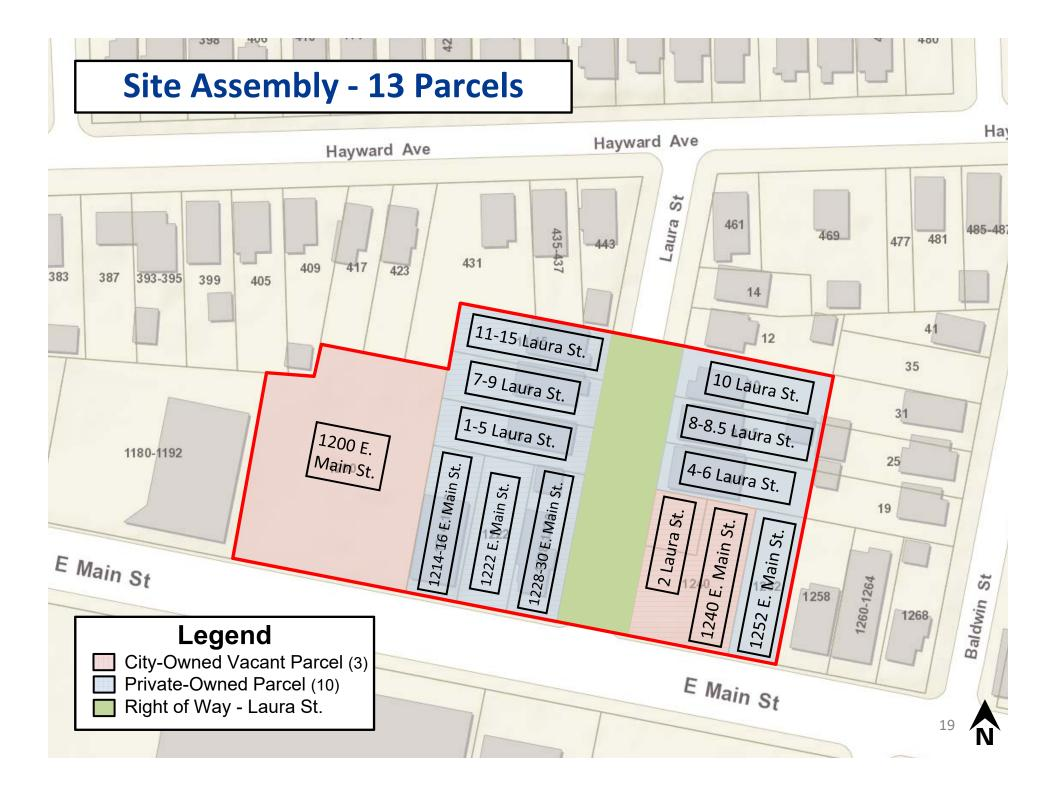


Through this process the City identified 1200 East Main Street and adjoining parcels as an optimal location for the Section Office and NSC.

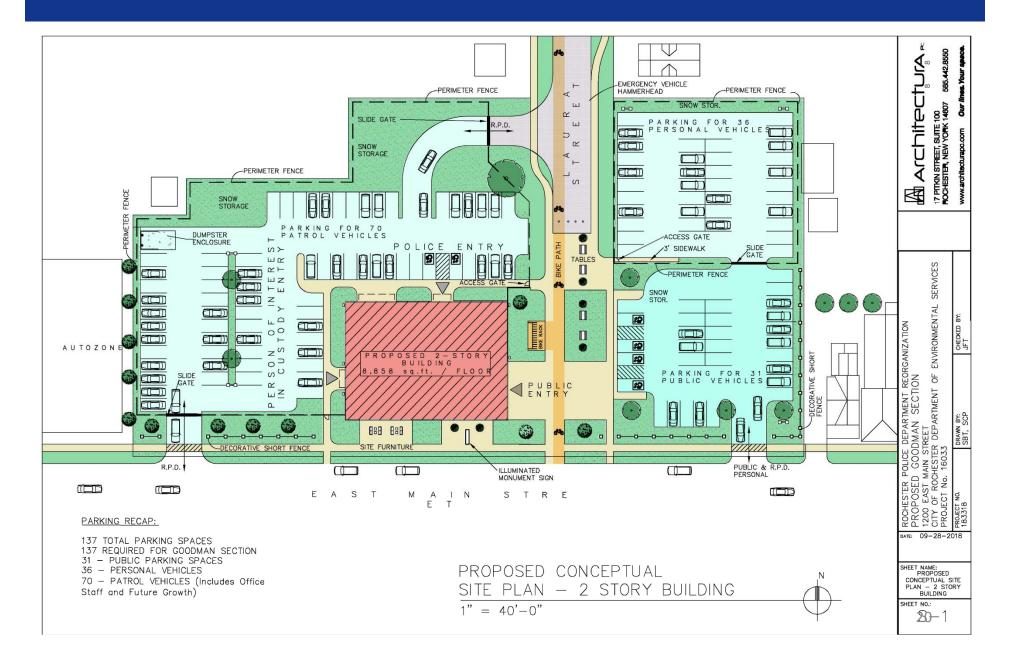


AERIAL MAP





EARLY CONCEPTUAL SITE PLAN



This location would...

- Revitalize numerous underutilized vacant City parcels including a City Brownfield Cleanup site.
- Provide a prominent new anchor to promote vibrancy and improved customer service.
- Provide a centralized and highly visible location for the Section Office and NSC.
- > Be readily accessible along a RGRTA bus line.

GREEN INFRASTRUCTURE POSSIBILITIES

The City has applied for a Water Quality Improvement Project (WQIP) Grant through the New York State Consolidated Funding Application (CFA) process.

Green Roof

- Stormwater Planters
- Rain Gardens
- Permeable Asphalt and Concrete Pavement
- Educational Displays







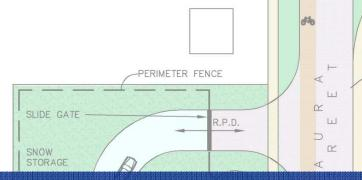
Next Steps

Council Authorizations (Late 2018/Early 2019)

- Land Acquisition (Negotiation and/or condemnation process)
- Official Map Amendment (for Laura St. Right of Way)
- Zoning Map Amendment (Zoning designation changes to be determined)

Relocations (Schedule to be determined)

- Architectural and Engineering Design and publically bid (Schedule to be determined)
- Demolition and Construction (Schedule to be determined)



EMERGENCY VEHICLE

SNOW STOR

HAMMERHEAD



RECAP:

TOT

0-0

SLIDE

GATE

R.P.D.

PERIMETER FENCE

THANK YOU FOR YOUR FEEDBACK!

