

Eastman Trail Phase 1 Ridgeway Avenue Segment

PIN 4CR0.07

City of Rochester and Town of Greece Monroe County

Public Information Meeting April 7, 2021



Meeting Format

- Please use the chat feature to provide your name and contact information so we can take attendance.
- All participants will be muted during this presentation.
- Please use the "raise hand" feature at the end of the presentation to ask a question.
- Any participants attending this meeting from a phone can dial *9 to "raise your hand" at the end of the presentation to ask a question.



Agenda

Background

Location, Studies, Associated Projects

Project Overview

Project Objectives and Improvements

Construction

Timeline

How to Provide Input

Contact Information

Questions & Answers







Project Team

Mayor

DES Commissioner

City Engineer

Project Manager

NYSDOT Project Liaison

MCDOT Project Liaison

Design Consultant

Lovely A. Warren

Norman H. Jones

Holly E. Barrett, P.E.

Jeffery J. Mroczek, R.L.A.


Jay R. Reisinger, P.E.

Thomas Polech, P.E.

C&S Companies



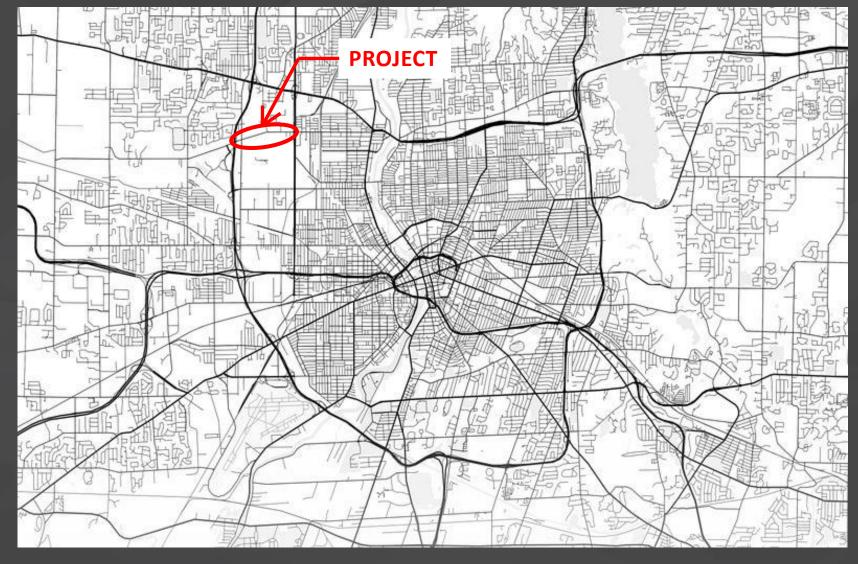




Background Location, Studies, Associated Projects



Project Location




Ridgeway Avenue, Latona Road to Mt Read Boulevard





2013 Planning Study

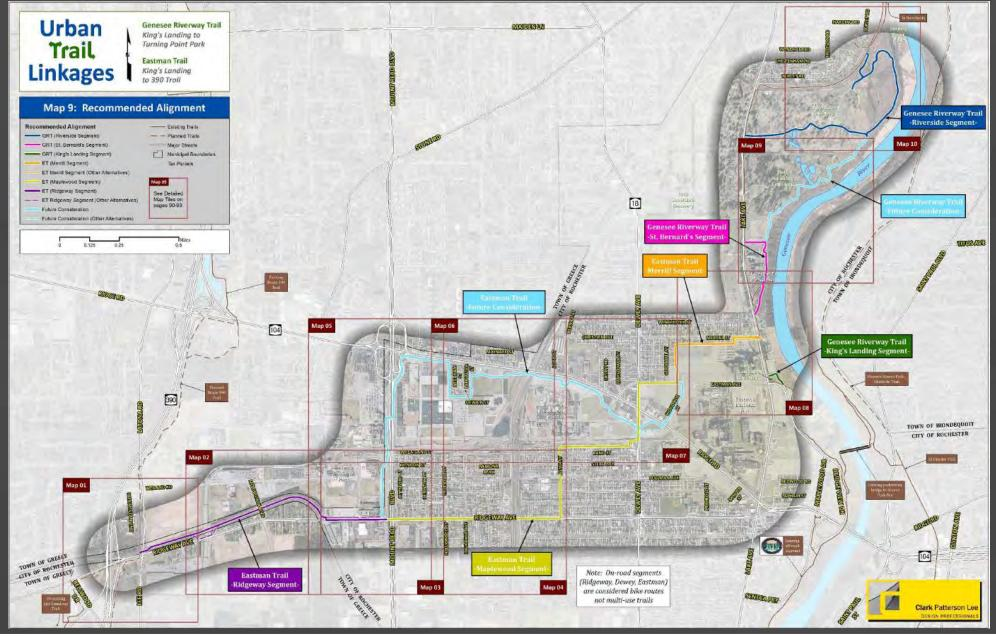




https://www.cityofrochester.gov/urbantraillinkages



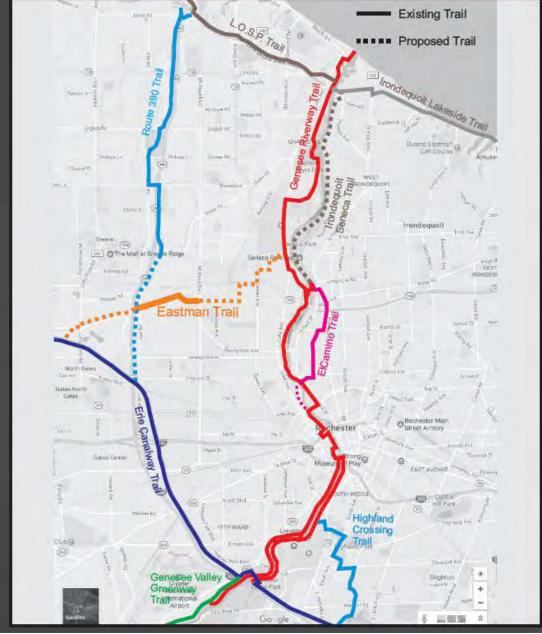








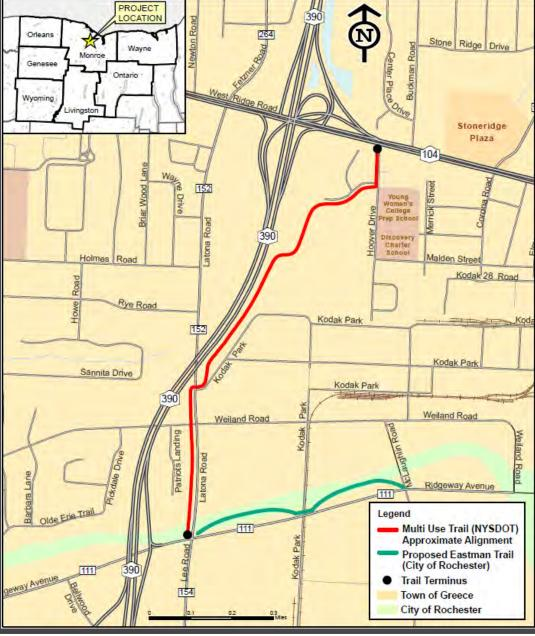
Regional Trail Network





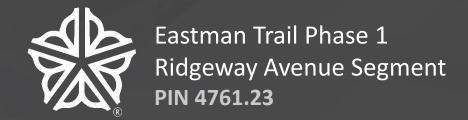


Route 390 Trail









Project Overview

Project Objectives and Improvements



Project Objectives

- Connect the Route 390 to the Genesee Riverway Trail and expand the overall trail network
- Provide safer and improved accommodations for multi-modal transit
- Provide recreational opportunities to residents and promote physical activity
- Enhance the attractiveness and viability of the new Eastman Business Park to encourage regional economic success





Project Improvements

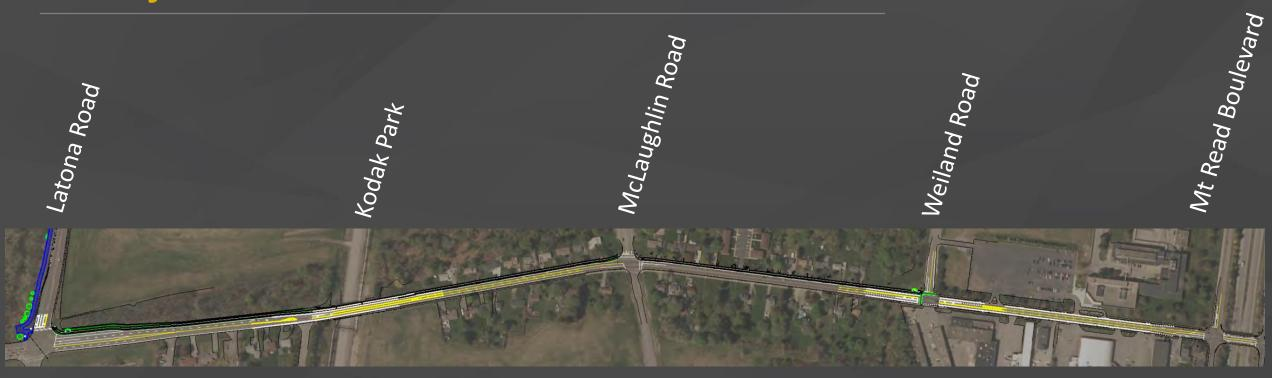
- New Sidewalk between Latona Road and the Kodak Park bridge
- Increasing the sidewalk width over the Kodak Park bridge
- Sidewalk widening from the Kodak Park Bridge to Weiland Road
- Installation of bike lanes from Weiland Road to Mt Read Boulevard
- Landscaped bench locations







Project Corridor

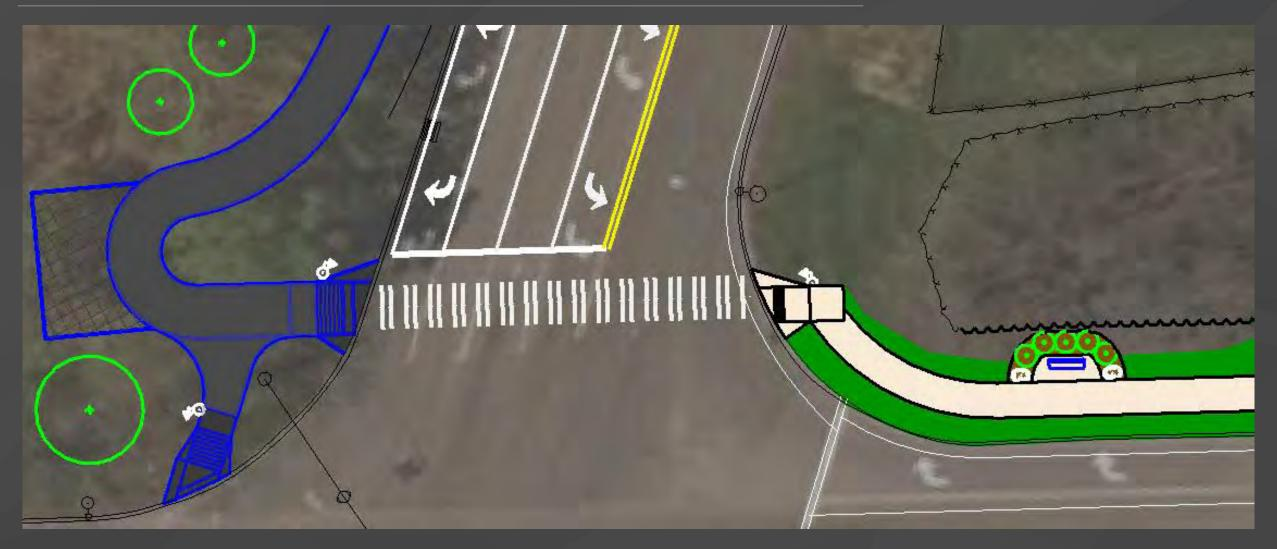


Ridgeway Avenue





Latona Road Crossing

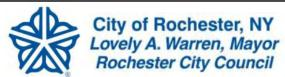






Latona Road to Kodak Park








Latona Road to Kodak Park







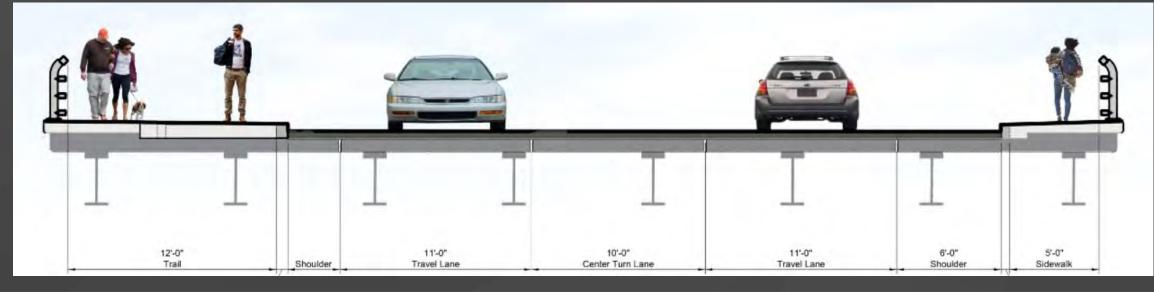
Kodak Park Bridge













Kodak Park to McLaughlin Road

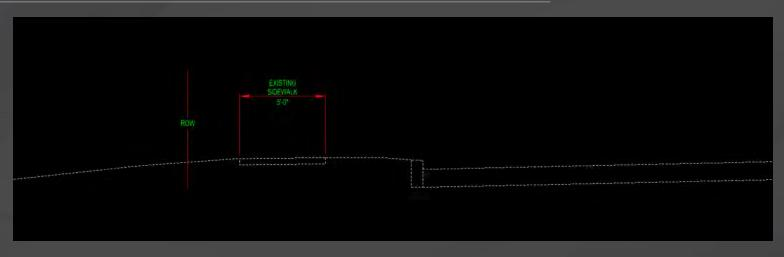






Kodak Park to Weiland Road

Existing



Proposed







McLaughlin Road Crossing







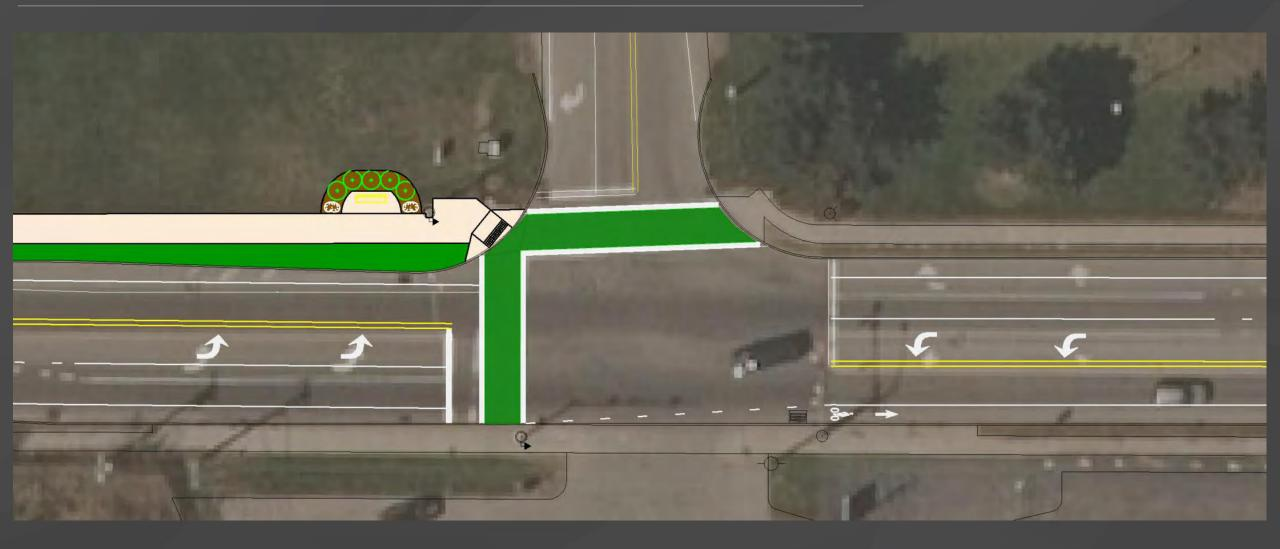
McLaughlin Road to Weiland Road







Weiland Road Crossing







Weiland Road to Mt Read Boulevard








Weiland Road to Mt Read Boulevard









Construction Timeline



Project Timeline

Preliminary Design

2017-2020

Detailed Design

Ongoing

Design Approval

April 2021

Bid/Award


May – July 2021

Construction

August 2021 – Spring 2022







How to Provide Input Contact Information



Contact Information

The presentation will be posted to the project webpage at: www.cityofrochester.gov/EastmanTrail

Comment may be submitted to the Project Manager until one week after this Public Meeting. Any comments received by Wednesday, April 14, 2021 will be recorded and answered in the public meeting minutes.

City Project Manager

Jeffery J. Mroczek, R.L.A.

Email: Jeff.Mroczek@CityofRochester.Gov

Phone: (585) 428-7124





Questions & Answers



If you are on a computer:

Use the "raise your hand" feature to ask a question

If you are on a phone:

Dial *9 to "raise your hand" to ask a question



